Summary



Knoxville Regional TPO 2050 MTP Update

Public Outreach Round #1

February 2024

Meeting Locations

Round #1 - Community Engagement - three (3) meetings:

- 1. Monday February 12, 2024 from 4-7 pm at Knoxville Area Transit Center (20+ participants)
- 2. Tuesday February 13, 2024 from 12-1 pm <u>virtual</u> meeting via zoom (16+ participants)
- 3. Tuesday February 13, 2024 from 4-7 pm at Blount County Library (17+ participants)

Members of the project team hosted several community events for the Mobility Plan update. Notification of these events were posted to the project website, shared via email from TPO staff to stakeholder / newsletters, and promoted by Technical Advisory Committee members to their local constituents.

Virtual Meeting Format (12-1 pm)

Online attendees were provided with a 15-min project description of the Mobility Plan, the KRTPO region, our partners, and how their input is valuable to the planning process. Polling question using Mentimeter offered feedback opportunities, in addition to the Zoom chat box. Polling questions included:

- Name your favorite PLACES in the Knoxville area up to five (5) locations
- Modes of travel that YOU use to move around the region (all that apply)
- Your biggest transportation issue
- What transportation topics should this plan focus on (up to two)
- Which trends may have the most impact on this region in the future
- What makes transportation more challenging (up to two)

Discussion of polling results and chat box contributions allowed for additional insights, and clarification.

In-Person Open House Format (4-7 pm)

Open House stations allowed attendees to learn and share their insights for the Mobility Plan, notably:

- Regional Assets attendees were asked three prompts, recording their responses on post-it notes
 - a) Your favorite thing about this region is...
 - b) One thing you would fix...
 - c) Your life would be easier if...
- Visioning Exercise open-ended
 - o What could this region look or feel like by 2050
- Issues Mapping Station: featuring a large-scale map of the regional roadway network
 - a) What places you visit often (or would like to)?
 - b) What gets in your way?
- Interactive Word Cloud Station Mentimeter poll using a QR code to join
 - o What are your favorite places in/around this region? (up to five)
- Mental Mapping Exercise draw your commute to work/school, noting landmarks
- Comment Station open-ended comments of items that we may have missed
 - Demographic information was voluntary, for comparison with survey participants to date



Summary of Feedback Received – selected themes / consolidated

Favorite things about the Knoxville / Maryville region...

- KAT service and free downtown trolly
- Parks and greenspaces / greenways / Mountains and rivers / Rural areas / Open land
- Farmers Market / Library / Zoo
- Perfect size city
- Farm lands / Small Town / Walkable downtown Maryville

One thing I would fix...

- Better connectivity of roadways
 - o Narrow roadways in rural areas
 - o "Wider is not better"
- More bus service / evening and late night service
- Holistic mobility (choices) / Safe options for walking or biking / wider sidewalks / inconsistent sidewalks
 - o Bikeway gaps / separated bikeways
 - o More greenways / conserve wildlife / more trails south of Maryville
 - "Pedestrians are overlooked"
- Preserve open spaces, while adding density in urban areas
- Pedestrian timing of traffic signal on Magnolia (too short)
- Alcoa Highway bike lanes just end
- Kingstone Pike / fix existing roads first, no more new roads / No bypass around Maryville

My life would be easier if...

- Transit service later into the evening / longer hours / more frequent service / closer to my house
 - o Microtransit service to existing bus lines
 - o Rideshare + local shuttle buses (circulator)
- No on-street parking / more convenient on-street parking
- Connecting greenways / more trials
- Population growth was slower / more manageable
- eBikeshare program / sidewalks / bike safety bells
- Share the road
- "Fewer new residents"

What could this Region Look Like or Feel Like by 2050

- Density of development (housing) to be more walkable / Transit oriented development
 - o Housing choices / affordable housing
 - o Mobility without the need for a car / Fewer cars / more transit
 - o Better planning for density and walkability / less pavement
 - o Avoid sprawl and office parks
 - o Controlled population growth / Small Town feel / More greenspaces
- Safety: Vision Zero goals, and reducing speeds
 - o Improved visibility on our roads (lighting, and reflectivity)
- Transit services: regional options, and more downtown circulator(s)
- Attractive streetscapes with more trees / shade / more greenspaces
 - More sidewalks
 - o Balance of open spaces, housing, parks, and roadways / Outdoor living!
- Community belongingness, and happy citizens / slower growth rates
- Complete the highway projects: I-75/40 connector; Pellissippi Parkway I-140 extension
- Air quality improvements / alternative fuels / electric school buses
 - Solar panels within parking lots
 - o Protect the environment
- Bikeways, especially separated from cars
 - o Bike repair / maintenance stations



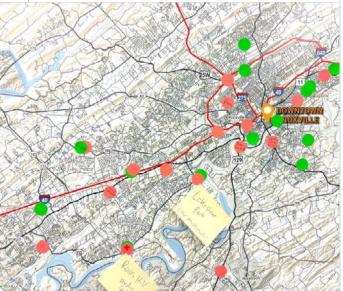
Example Photos from Open House Events









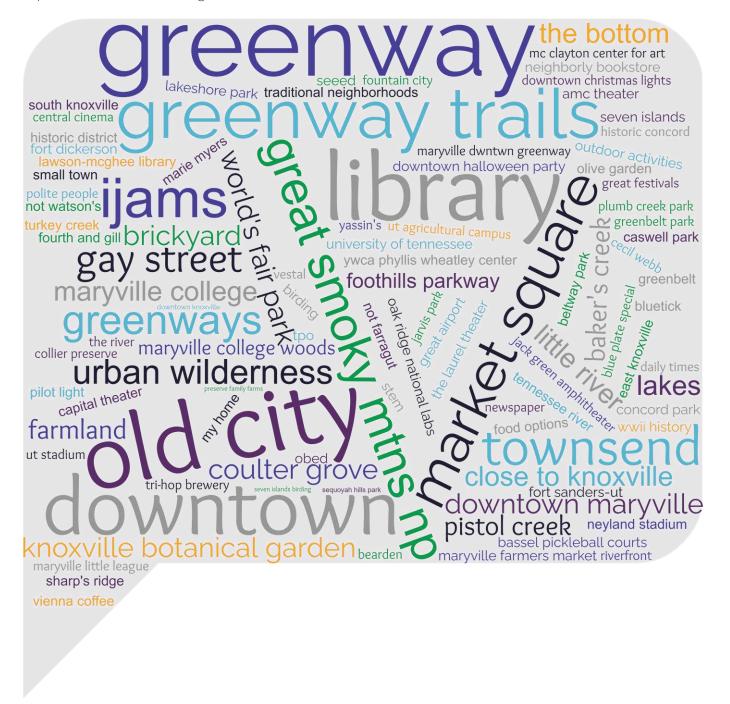












ATTACHMENTS

- Virtual Open House Results (slides) PDF
- Visioning Exercise What could this region look or feel like by 2050 PDF
- Mental Mapping Exercise Draw your commute to work/school from memory PDF
- Comment Cards PDF
- Comment Cards Demographics summary PDF

Stantec



Who is this plan?



Knoxville TPO

Amy Brooks

Amy.brooks@knoxplanning.org

Mike Conger

mike.conger@knoxplanning.org

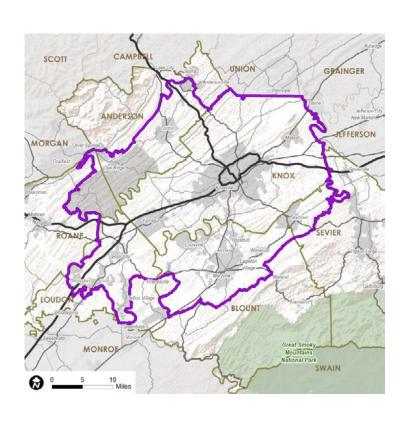
Craig Luebke

Craig.Luebke@knoxplanning.org **Doug Burton**

Doug.burton@knoxplanning.org

Ally Ketron

Ally.Ketron@knoxplanning.org



Project Teammates





















































3

Today's Topics

- 1. What is this Plan?
- 2. What do we (think we) know?
- 3. Tell us about... [Polling]
- 4. How to stay connected

Visit www.Menti.com

- Use code 5607 5575
- or take a photo of this QR code



Name your favorite <u>PLACES</u> in the Knoxville area

MOBILITYPLAN 2050

Metropolitan Transportation Plan is...

- Federally-required: all TPOs must do this every ~4 years!
- Long-range: 20+ years
- Multimodal: walking + biking + transit
- Fiscally-constrained: based on costeffectiveness and needs
- Representation of **YOUR** local goals / needs

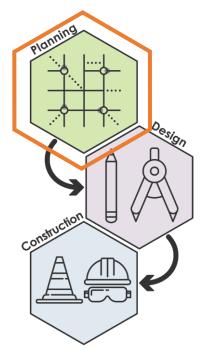




5

Why Long-range Planning?

- "30,000-foot viewpoint"
- First of many steps
- Vision for the future Be bold!
- Prioritize needs
- Step 1 in 3-step process →





Why are YOU here?

- ✓ Validate issues
- ✓ Identify problem areas or corridors
- Guide multimodal recommendations
- ✓ Suggest priorities

MOBILITYPLAN 2050

7

General Timeline



20+ month time frame

MOBILITYPLAN 2050

Outreach to date

- 3,280+ e-newsletter recipients
- 690+ survey participants
- 330+ point of interest added
- 84 focus group participants
- Three (3) Community Events this week:
 - Monday evening 4-7 pm
 - Tuesday afternoon <u>virtual</u> 12-1 pm
 - Tuesday evening 4-7 pm





9

Today's Topics

- 1. What is this Plan?
- 2. What do we (think we) know?
- 3. Tell us about... [Polling]
- 4. How to stay connected



Cultural Amenities



Music Scene (Bluegrass, Country)



University of Tennessee, Knoxville • Education & employment

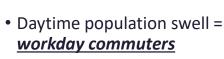




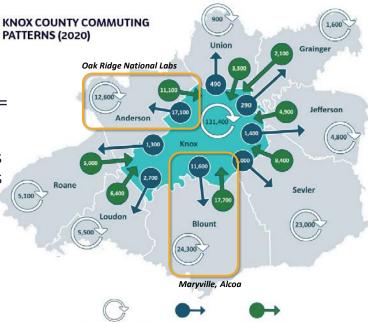
Great Smoky Mountains / Recreation

MOBILITYPLAN 2050

12



• Anderson, Blount counties are also employment hubs

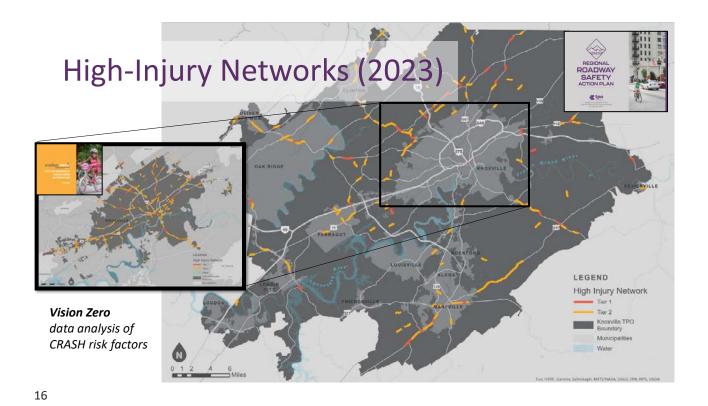




same county

Knox County







Today's Topics

- 1. What is this Plan?
- 2. What do we (think we) know?
- 3. Tell us about... [Polling]
- 4. How to stay connected

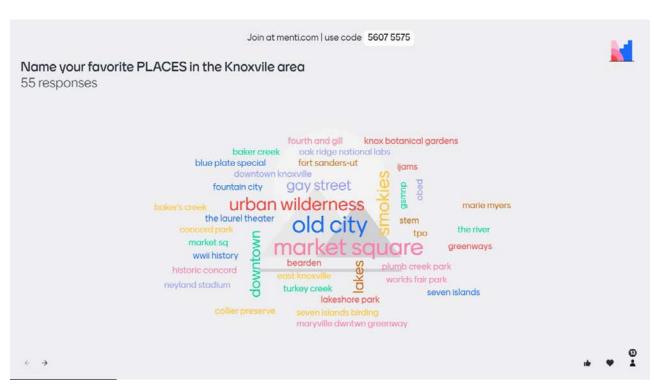
Visit www.Menti.com

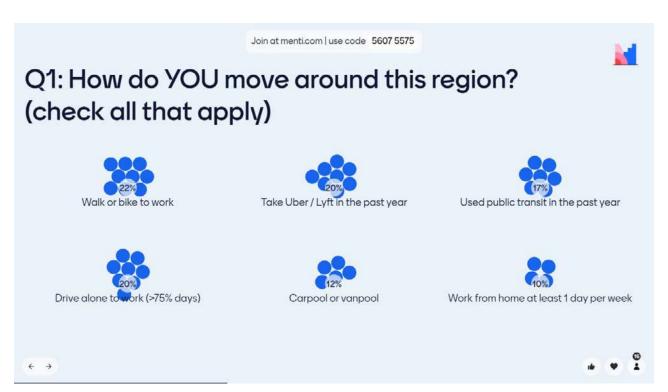
- Use code 5607 5575
- Or take a photo of this QR code

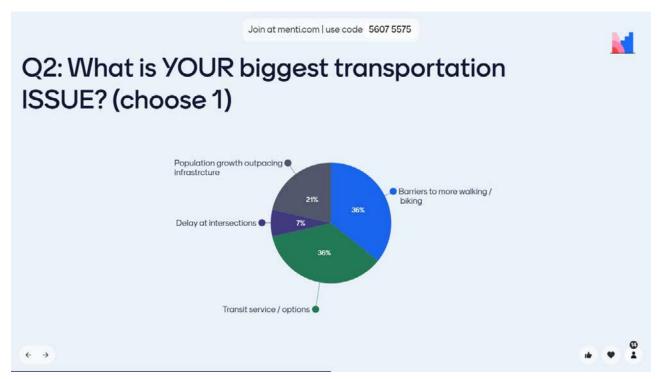


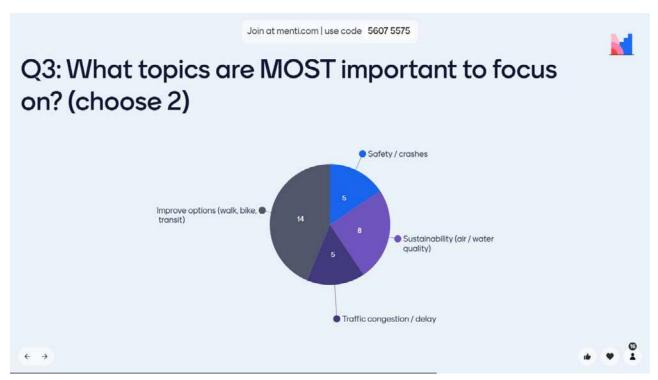
Name your favorite <u>PLACES</u> in the Knoxville area

MOBILITYPLAN 2050













Today's Topics

- 1. What is this Plan?
- 2. What do we (think we) know?
- 3. Tell us about... [Polling]
- 4. How to stay connected



How to Stay Connected

- www.KnoxMobility.org
 - Feedback tab

THANK YOU!



MOBILITYPLAN 2050

Mobility Plan 2050

VISIONING EXERCISE

What <u>COULD</u> this region <u>LOOK LIKE</u> or <u>FEEL LIKE</u> by 2050?

Easy walkability via sidewalks safe crossings Shade, etc within the city + between cities of Manyorle + Alcoa

Less traffic consistent. Decreate size of intersection-maybe more round abouts. Option for park-n-ride it traveling from Blant Co to Knowile.

More open space both for walkers / bikors + Cardrivers.

Perhaps wider sidewalks upmore trees

Derhaps wider sidewalks upmore trees

divided streets up boulevards / central trees in mediam divided streets up boulevards / central place that is in downtown like

Central place that is in downtown like

Tounders Square that has connectiveness valiating out to make it lady or people to access.



VISIONING EXERCISE

What <u>COULD</u> this region <u>LOOK LIKE</u> or <u>FEEL LIKE</u> by 2050?

Slow down development to maintain more of the small town atmosphere

VISIONING EXERCISE

What <u>COULD</u> this region <u>LOOK LIKE</u> or <u>FEEL LIKE</u> by 2050?

A balance between open spaces, ontdoor grathering spaces, green spaces & traffic thousing / buildings. Avoid excess buildings to uncete! Any new development needs to incorporate walking / wheel chair move-ment / access. Sort of similar to fussganger zones in Germany where parking is outside of development, allow for walking within the development,



VISIONING EXERCISE

What <u>COULD</u> this region <u>LOOK LIKE</u> or <u>FEEL LIKE</u> by 2050?

Nodal Transit Oriented Development

Protected Green-space

More neighbourhood comm. scale parks

More required sidewalks

Required connectivity.

VISIONING EXERCISE

What <u>COULD</u> this region <u>LOOK LIKE</u> or <u>FEEL LIKE</u> by 2050?

- MOVE I-75/I-40 Thru TRAFFIC OFF OF CHRRENT
 I-75/I-40 ROAD SPACE.
- Pellissippi Intersection with I-40 TRAffic Back-up Daily 4-7 PM Eastbound.
- Complete I-140 Extension.





VISIONING EXERCISE

What COULD this region LOOK LIKE or FEEL LIKE by 2050?

Fewer cars — Some mass transit

More walkability + bicycles

With better planning, we could have neighborhood

Modes that connect with trans, schools,

Shopping, etc without destroying trees and

gruenspace.

Less pavement. More natural spaces

VISIONING EXERCISE

What <u>COULD</u> this region <u>LOOK LIKE</u> or <u>FEEL LIKE</u> by 2050?

MORE DER CHIEF IN DOMERN MATTER, PLACE MIKE X, 30/2)

REAL ARCHAD BASSING BALLORY & TOPS DE ROAD

GROWTH IN EAST CARY COUNTY

ASSTRONAL SECRETARIES IN BIOLOT COUNTY COMMENTS LAND SIGNATURE

TO BREADING IN ALCOHOL THANKY THE



VISIONING EXERCISE

What COULD this region LOOK LIKE or FEEL LIKE by 2050?

<u> </u>	
- More Greenspiel - Controlled Growth	
- Upgrade Current Roads	
- Protect Environment.	

VISIONING EXERCISE

What <u>COULD</u> this region <u>LOOK LIKE</u> or <u>FEEL LIKE</u> by 2050?

Dente Development / redevelopment in episting municipal centers and low density / natural spaces that can be reached by mass / shared transit.

Avoid sprawl, office parks, residential cul-de-saws, Plenty of services, retail, etc in dense centers, calm + nature everywhere else.



VISIONING EXERCISE

What <u>COULD</u> this region <u>LOOK LIKE</u> or <u>FEEL LIKE</u> by 2050?

By 2050, our region could be a leader in how to effectively balance development and commerce with reveal economy and agriculture. Blount County Could invest in putecting agricultural zones, create incentives for retiring farmers to sell to younger, farmers to sell to younger, farmers thist" philosophy about one roads and highways instead of insisting that all new highways instead of insisting that all new roads are better. This region could be a roads are better. This region could be a leader for the state of Tennessee, which has agriculture on the state seal, along with connerce. In 2050, we could have smart growth and farmand and conservation easements for all to enjoy. We could see the end of the push for the pelission parkway extension.

VISIONING EXERCISE

What <u>COULD</u> this region <u>LOOK LIKE</u> or <u>FEEL LIKE</u> by 2050?

More greenspace - loss roads



VISIONING EXERCISE

What COULD this region LOOK LIKE or FEEL LIKE by 2050?

- Pices the Endougles and Street horning.

- Down form development.

- Greenway true is.

- Motels.

- Park.

- Estat futivits.

- College | Education development.

VISIONING EXERCISE

What <u>COULD</u> this region <u>LOOK LIKE</u> or <u>FEEL LIKE</u> by 2050?

- * Cleaner air from less traffic congestion / illing & more electric / active transportation
- * Streets with safe speed limits, pratected bike lanes, & unbroken, connected ridewalks
- * A thowing, accessible community led micro mobility system for each xegion
- * Preserved open spaces, increased whom tree carrepy, expanded greenways
- * ENDE campatability for all new builds & fully electric fleets for buses, trucks, etc
- * Workforce development programs to help funnel youth into green transportation jobs
- * Increased autonomy through greater, safe transportation options



VISIONING EXERCISE

What <u>COULD</u> this region <u>LOOK LIKE</u> or <u>FEEL LIKE</u> by 2050?

- Light real Jexpress has from downtown to Getlinburg, airport & Cades Cole
- coinestre greathery resourch designed for thransportation as much as or more than for recreation
- limit through fraffic in downtown
- better utilization of represent for aesthetic & exceptional benefit (pudicy owned)
- rail access to Nashville, Chattanoogs, Atlanta is Antrak
- Klas feel state and have thun whole wasking a billing to school
- will development supports wellcade, blesse, tracit accessible communities
- government principes local lifestyles over tourist experience
- cost of living is accessible for service industry workers, teachers, etc.

HOBILITY? AN

VISIONING EXERCISE

What <u>COULD</u> this region <u>LOOK LIKE</u> or <u>FEEL LIKE</u> by 2050?

```
The could smell better become nobedy's burning gasoline.

The could have extensive downtown tree canopy.

The could have a large downtown area that's car free.

The could have a large downtown area that's car free.

The could have heat reflecting parement on major streets.

The could have heat reflecting parement on major streets.

The could have protected bike lanes all over town.

The could have a bicycle freeway.

The could have a bicycle freeway.

The could have EVSTE at all the more theatres a concent venues.

The could require permable parement the solar canopies in all particing lots.
```



VISIONING EXERCISE

What <u>COULD</u> this region <u>LOOK LIKE</u> or <u>FEEL LIKE</u> by 2050?

Compact housing developments + mixed use development to allow a less car-dependent lifestyle (connected sidewalk + bike lane networks)

-Reach Vision Zero goals

VISIONING EXERCISE

What <u>COULD</u> this region <u>LOOK LIKE</u> or <u>FEEL LIKE</u> by 2050?

Chattanotcha (may be Atlanta)

intentional bile transportation: protected lanes, signage, speed limits conductive to the growing active transport community.

Big car-free areas of downtown.



VISIONING EXERCISE

What COULD this region LOOK LIKE or FEEL LIKE by 2050?

- ⇒pedestrianized areas dounts in +other dense reignborhoods
- ⇒light rail + bustes connecting an parts of Knoxville of access to surrounding towns + GSMUP
- => protected tile lanes / bike routes through all neighborhoods connecting parks, stores, nightlife,
- > revival of trams downtown + Happy Holler
- ⇒ Henley Street converted to green space for an expansion of World's Fair Park
- => bike maintenance stations + changing for e-scooters+
- => affordable housing st people can live in the same

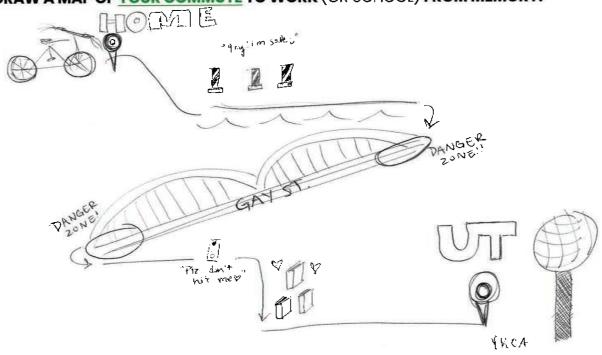
VISIONING EXERCISE

What <u>COULD</u> this region <u>LOOK LIKE</u> or <u>FEEL LIKE</u> by 2050?

We have inhuntful have t weather is good most of the firme but
the spind too much time inside & sur cars, major, buildings => need
juter accessibility to safe places, safe roads, safe neighborhoods and
schools try wilking: tiling, transit for all ages t abilities. Bu
Congruings tilibela munt codes need to focus on more differe
Induring with mixed situation marcial meas. Enocle or order
beyin neighborhoods where smidten from elementary to high
located
school can walk tribe to school on safe streets with sidewalks t
if the facilities

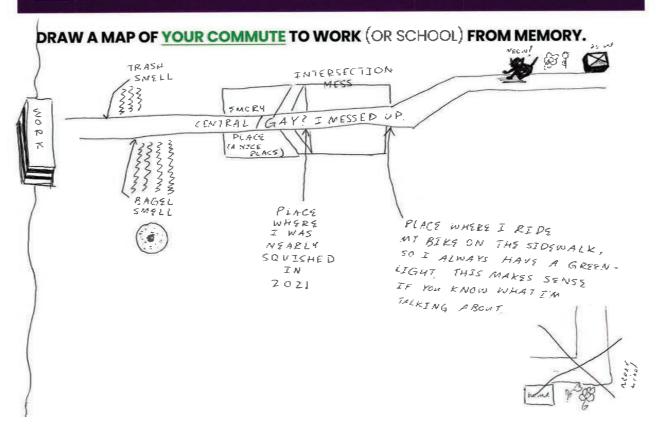
MENTAL MAPPING EXERCISE

DRAW A MAP OF YOUR COMMUTE TO WORK (OR SCHOOL) FROM MEMORY.





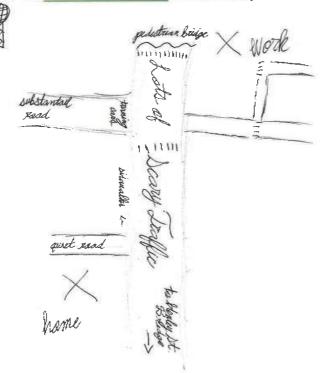
MENTAL MAPPING EXERCISE





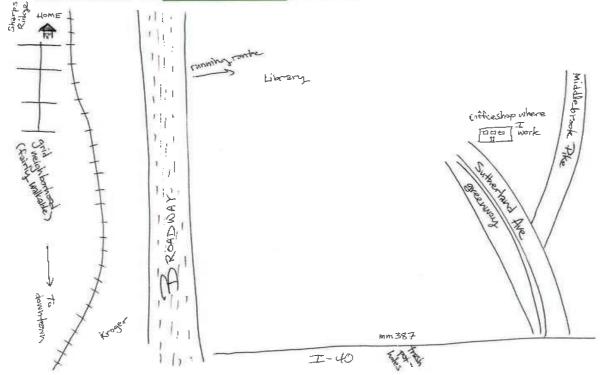
MENTAL MAPPING EXERCISE

DRAW A MAP OF YOUR COMMUTE TO WORK (OR SCHOOL) FROM MEMORY.



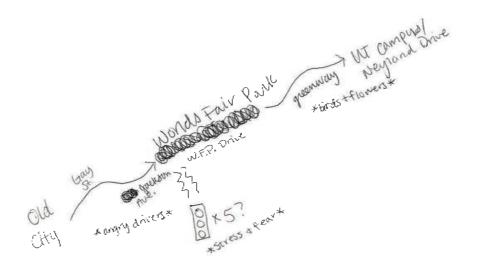


MENTAL MAPPING EXERCISE



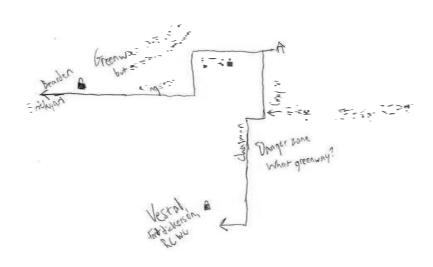
MENTAL MAPPING EXERCISE

DRAW A MAP OF YOUR COMMUTE TO WORK (OR SCHOOL) FROM MEMORY.

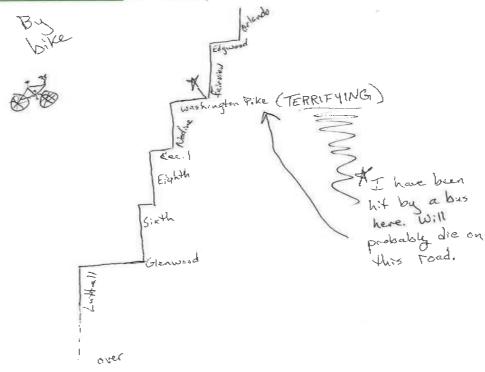


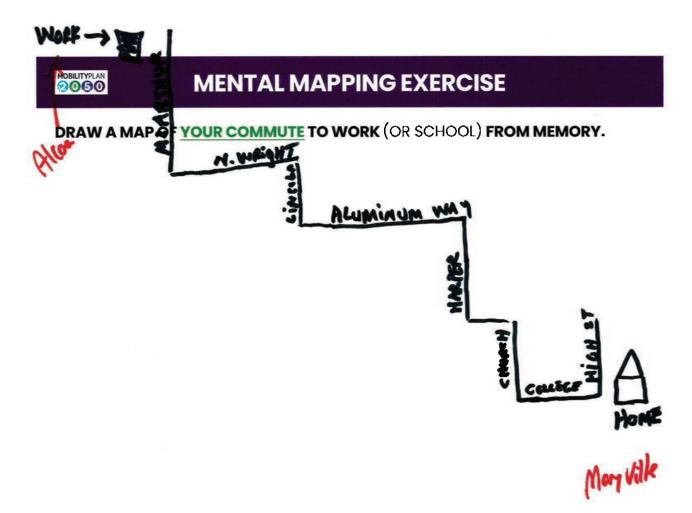


MENTAL MAPPING EXERCISE



MENTAL MAPPING EXERCISE

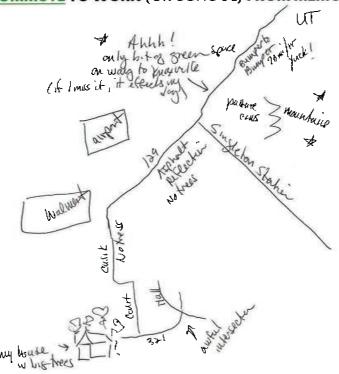






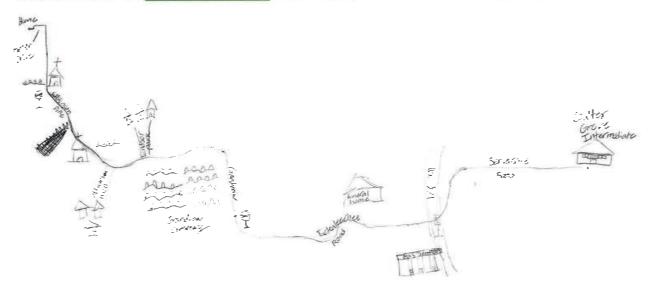
MENTAL MAPPING EXERCISE

DRAW A MAP OF YOUR COMMUTE TO WORK (OR SCHOOL) FROM MEMORY.





MENTAL MAPPING EXERCISE



MENTAL MAPPING EXERCISE

DRAW A MAP OF YOUR COMMUTE TO WORK (OR SCHOOL) FROM MEMORY.

grading Home School



Is there something we missed here today? Write it here!								
Thanh	you Son	nuch.	Apprecial	e Jou	askry			
			(demogra	phic qu	estions o	n the back		

COMMENT CARD



Is there something we missed here today? Write it here!						
you did a great	10b1					



something we missed here today? Write it here!
(demographic questions on the back,

COMMENT CARD



Is	there somethin	g we missed he	re today? Wri	te it here!
----	----------------	----------------	---------------	-------------

I would like to see more alignmen	1
with the Comprehensive land use & Trans	P
Plan that is happening in Blown Centry	1
How does this process dove tail into	
plans, that it would be great to	•
plans, that it would be great to See low they connect - or could connect.	
connect.	

(demographic questions on the back)



QUENTIONS ON OR ABOUT Pellissigp: PARKWAY EXTENSION - Tourism
(demographic questions on the bac

COMMENT CARD

MOBILITYPLAN 2050

(demographic questions on the back)

Is there something we missed here today? Write it here!
We hope the proposed Pellisippi Parkway Extension
is re-thought and never built. We do not need
a highway like that going nowhere in the valley of
our Little River. We need improvements to our
existing roadown network instead. Alcoa Highway is
getting Some help (thank you) but Chapman Hwy is avery
dangerous. Old us 411 is too busy + congested everywhere
in Blount Co. The older + smaller roads are in need
Si maintenance



Is there something we missed here today? Write it here!

I would love more greenways, bicycle lanes, SIDEWALKS in our Community! This is a great afternative to cars. However as I age I realize these modes will not be something I will be able to use. Eventually not even driving. I have leavned about micro transit in other cities. M.T. can pick a person up at home or a nearby stop. Then take them to a bas line or another destination. As our population ages this is needed. It's also need since buses and get to many parts of Kurwille, don't run at certain times. Families + individuals would have more access to doctors, shopping, enter tainment than they do now.

(demographic questions on the back)

COMMENT CARD

MOBILITYPLAN

Is there something we missed here today? Write	e it here!
A bigger mag would be nice for pointing specific areas / roads	
	-
(demographic questions	



Is there something we missed here today? Write it here!

Need more Sidewalks. I live
off of westhills on a dead end block
and trying to walk is risky because more
than my block is pisky because there are no
sidewalks and I have towalk in people's
yards when acar comes by

(demographic questions on the back)

COMMENT CARD



Is there something we missed here today? Write it here!
to Test Creek Ryots.
bus sure running
in that area 310 RE
They are claver from
Summit Leftigr/ hic que in his back

Knoxville Mobility Plan - Community Engagement - Round #1

Comment Card Demographics

Feb-24

14 Comment cards received

How did you hear about this meeting?	How long ha	ve you liv	ed within Eastern TN	What	is your	approximate age category
7 Email	-	0%	<1 year	1	7%	18 years or younger
6 Word of mouth	-	0%	1-5 years	3	21%	19 - 29 years
2 Newspaper	3	21%	6-10 years		0%	30 - 39 years
1 Family	2	14%	11-19 years	1	7%	40 - 49 years
16	9	64%	20+ years	1	7%	50 - 59 years
	14			8	57%	60 year or older
				14		_

What is the Zip code where you...

				WORK or				
	LIVE	Location		SCHOOL	Location	What	best de	escribes your race / ethnicity
4	37804	Maryville east	3	37801	Maryville southwest	12	86%	White / European descent
2	37803	Maryville south	1	37092	La Vergne	2	14%	Black / African descent
2	37915	Knoxville	1	37804	Maryville east		0%	Native Hawaiian / Pacific islander
2	37917	Knoxville north	1	37886	Maryville east		0%	Native American / American Indian
1	37772	Loudon County	1	37915	Knoxville east		0%	Asian / Middle Eastern
1	37886	Maryville east	1	37996	Knoxville		0%	Hispanic / Latino / Latinx
1	37902	Knoxville	6	Retired			0%	Other(s)
1	37909	Knoxville west				14		